



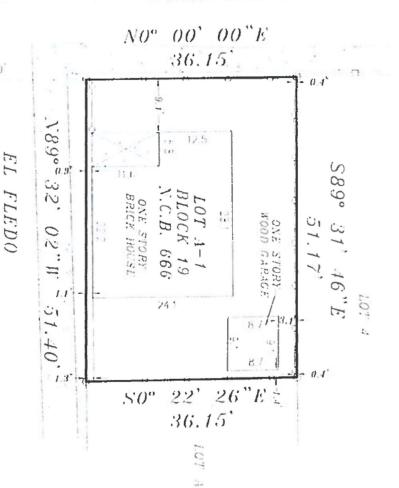
14. 19

(55 6 RICHT-OF-WAY)

209,49

·(1(1

(;()";



SOUTH DOT22'26 EAST ALONG OF NEAR A FENCE THE EAST LINE OF THE HEREN DESCRIBED TRACT NEED OF THE HEREN DESCRIBED TRACT NILLAST CORNER OF THE HERENN DESCRIBED TRACT NILLAST CORNER RIGHT OF WAY LINE OF SAID EL NORTH RIGHT OF THE NORTH RIGHT OF


JAKA .

BOA-21-10300159

Subject Property: 1118 South Mesquite Street




Rear Accessory Detached Dwelling Unit



Left Side of Property line 1" away



Two Story Structure




Left Side of Structure




Roof on Rear of Structure



Rear of Structure



Structure versus Rear Property Line



Rear Roof




Rear Property Line



Rear Property Line



Rear Property Line



Detached Structure



Surrounding Area



Surrounding Area

